Little River Band of Ottawa Indians Property Maps



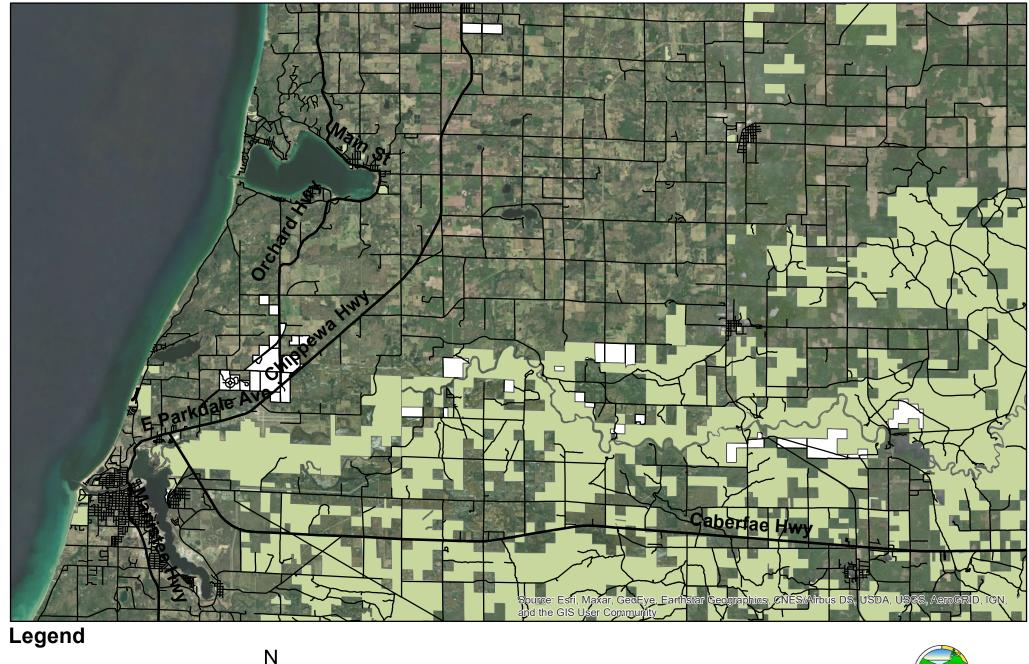
Disclaimer:

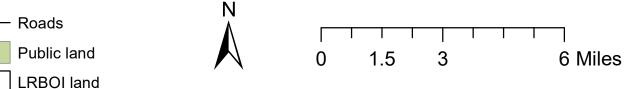
Information provided was current as of September 9, 2021. Property boundaries are approximate and should not be regarded as legal survey boundaries. Maps were created as reference to assist in locating properties and not to indicate any sort of hunting, fishing, gathering, or any other activities are permitted. Please refer to the hunting, fishing, and gathering regulations for official regulations. Maps were created in ArcMap 10.7.1 using data obtained from Esri, Maxar, GeoEye, Earthstar Geographics, CNES/Airbus DS, USDA, USGS, AeroGRID, IGN, GIS User Community, Michigan GIS Open Data, USFS, and data created in-house by LRBOI Natural Resources Department staff.

Table of Contents

Manistee County Properties (in northwest to southeast order)	
Manistee County Properties Overview	1
Manistee Township Properties	2
Golf Course Property	3
Becker road Property	4
Bialik road Property	5
Becker and Bialik road Properties	6
Rainbow Bend Property	7
Kettle Hole Property	8
River road Property	9
Griffith road and Bear creek Properties	10
Vitaz road Properties	11
Orchard Landing Property	12
Indian Village road Property	13
Vitaz road, Orchard Landing, and Indian Village road Properties	14
Highbridge and Oldhouse road Properties	15
Tippy Dam Property	16
Mason County Properties	
Custer Property	17

LRBOI Manistee County Land Overview

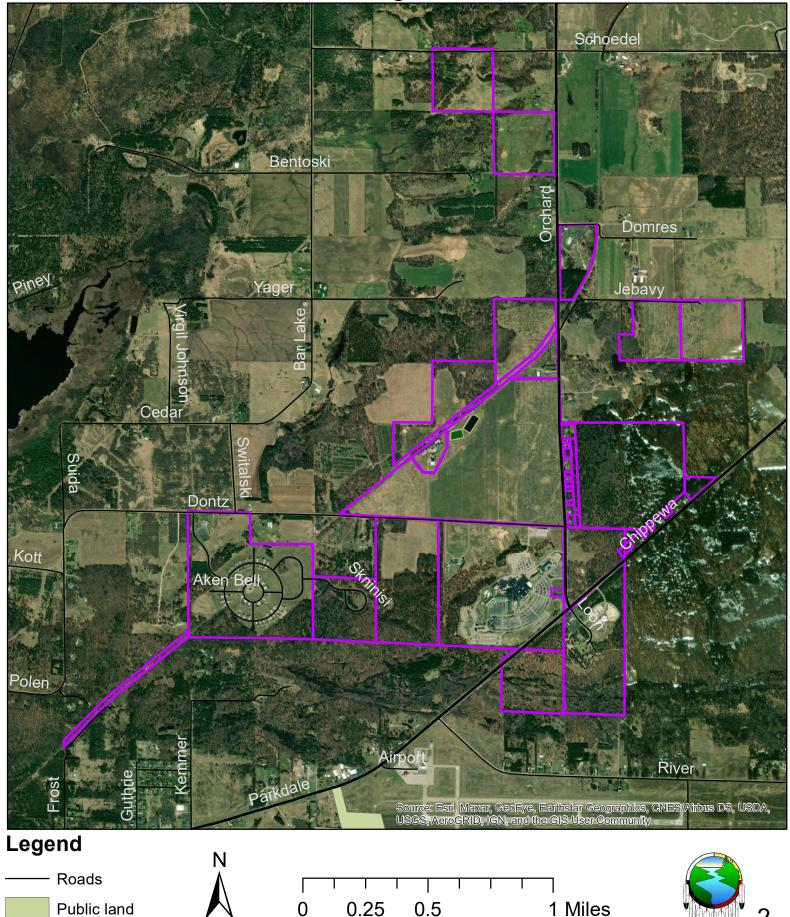






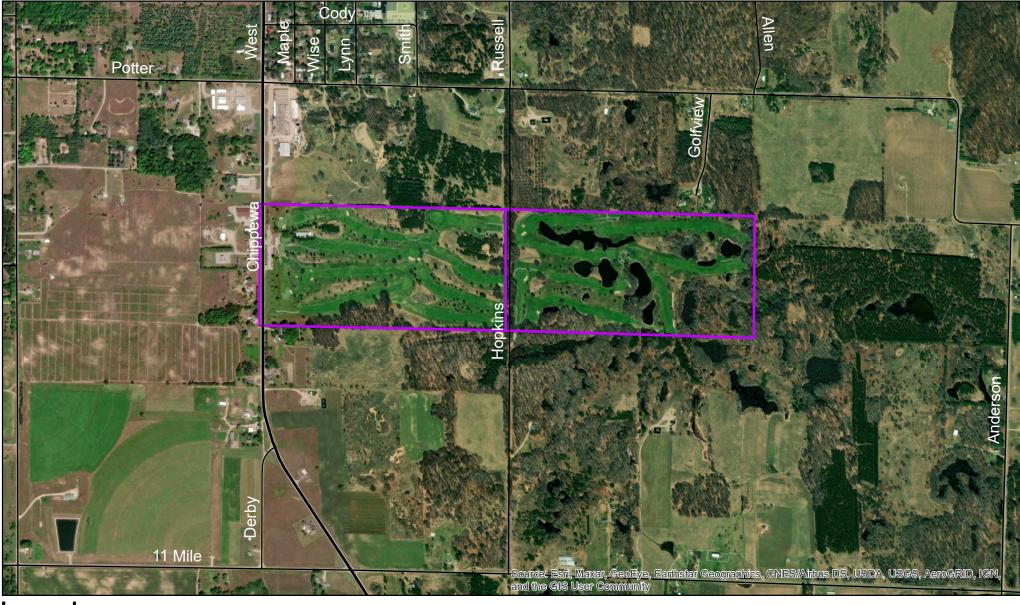
Manistee Township Properties


Total acreage = 1180



Golf Course Property


Total acreage = 162

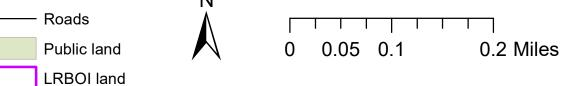






Becker road Property Total acreage = 85

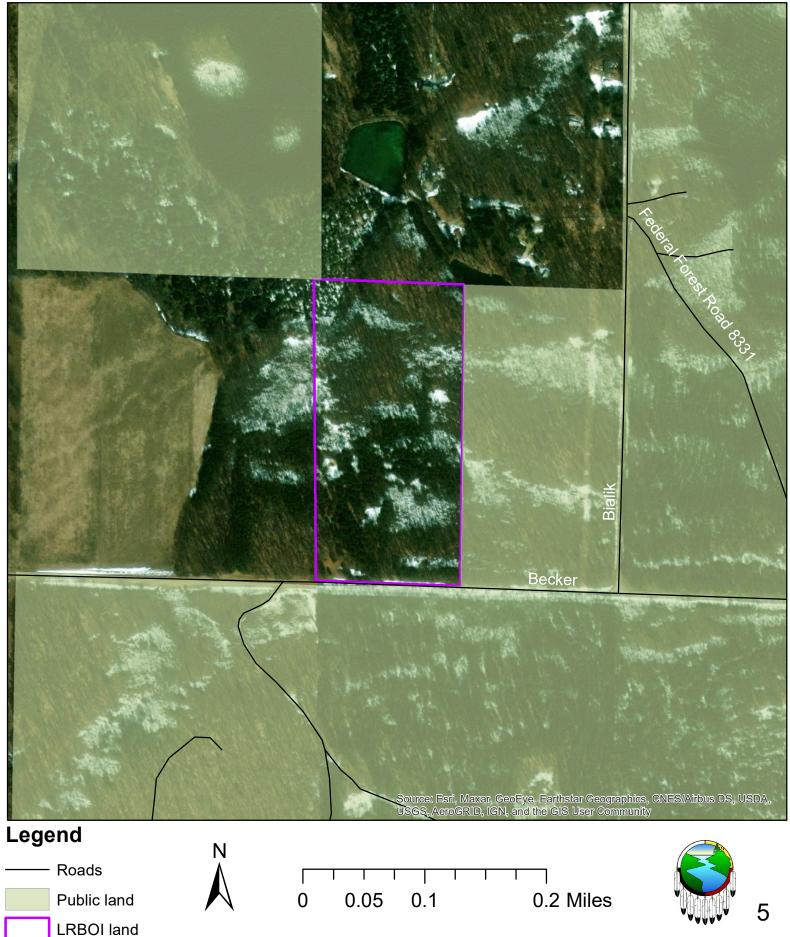




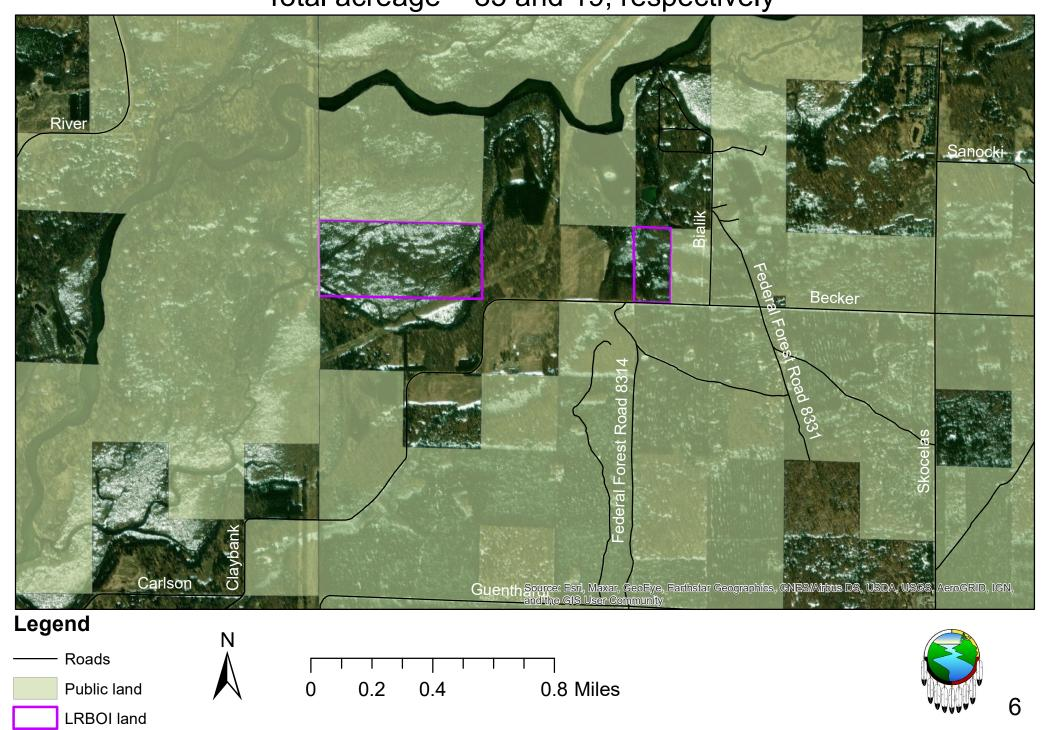


Bialik road Property

Total acreage = 19

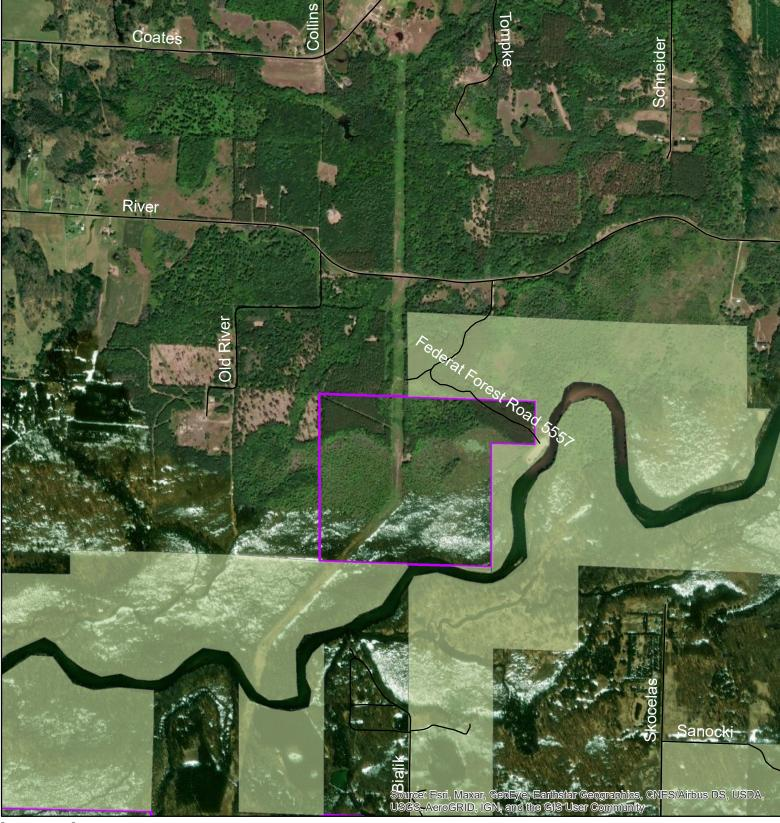


Becker and Bialik Properties Total acreage = 85 and 19, respectively



Rainbow Bend Property


Total acreage = 169





----- Roads Public land LRBOI land



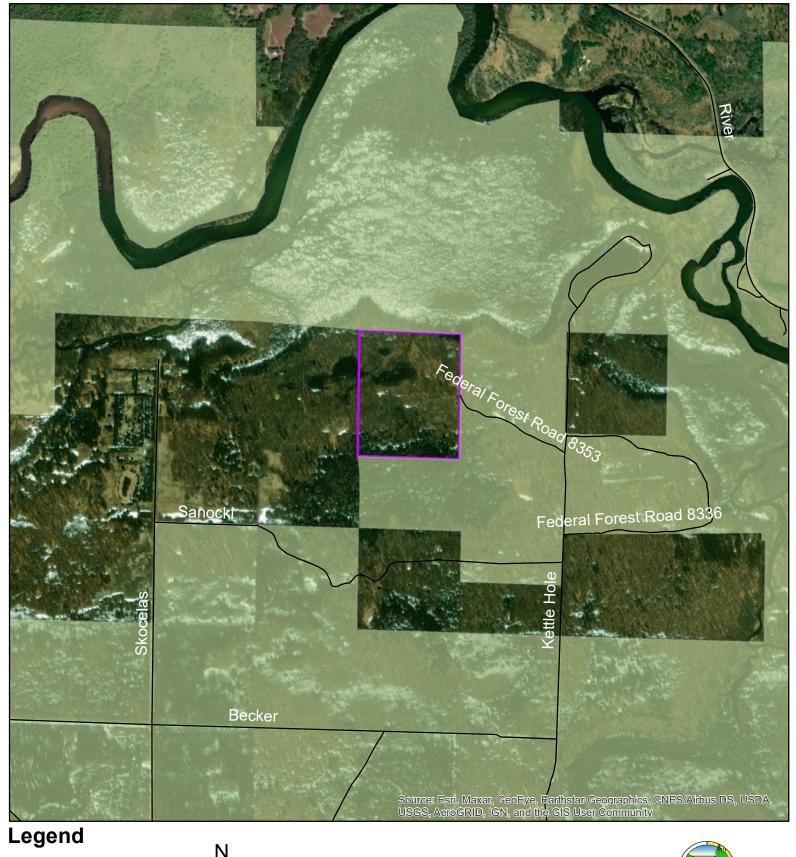






Kettle Hole Property

Total acreage = 50




0.15

0

0.3

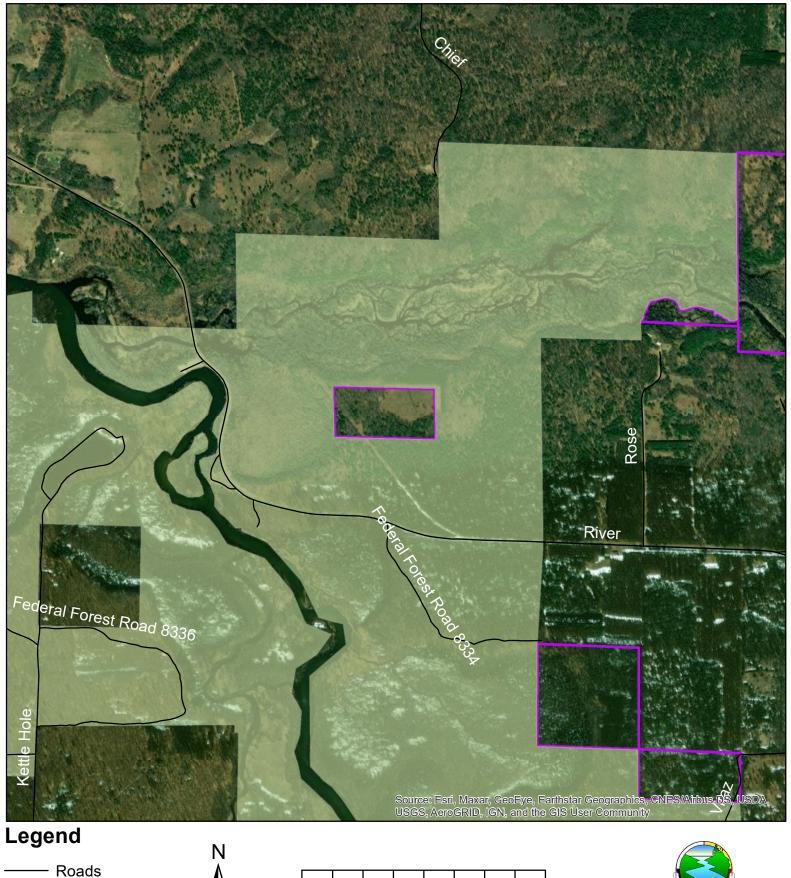
0.6 Miles





River road Property

Total acreage = 20



0.15

0

Public land

LRBOI land

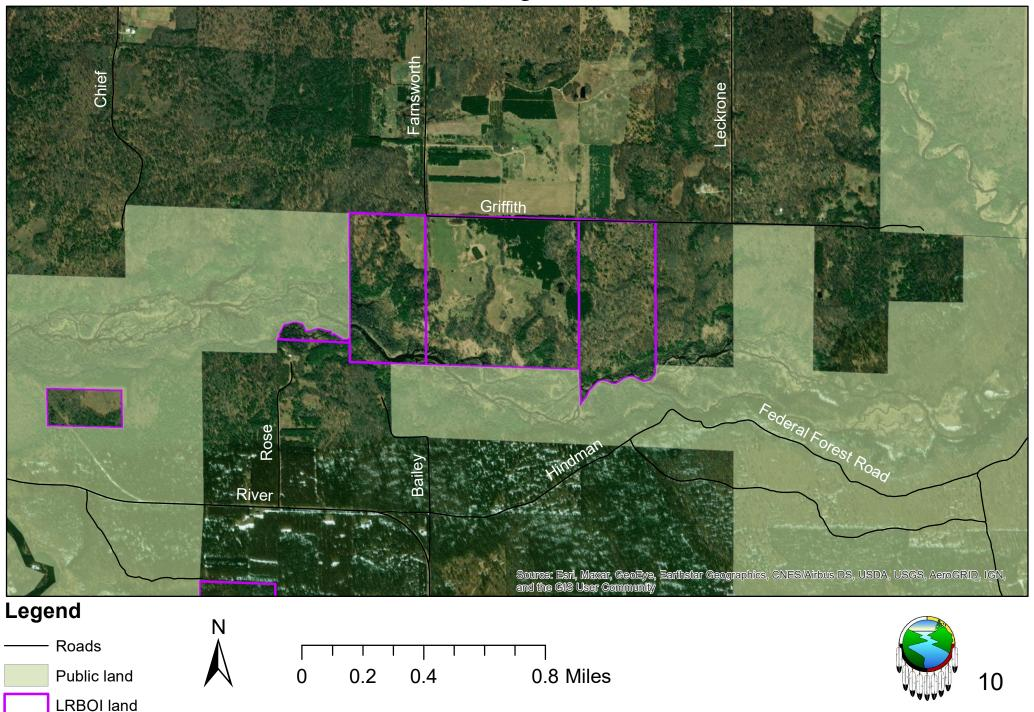
0.3

0.6 Miles

9

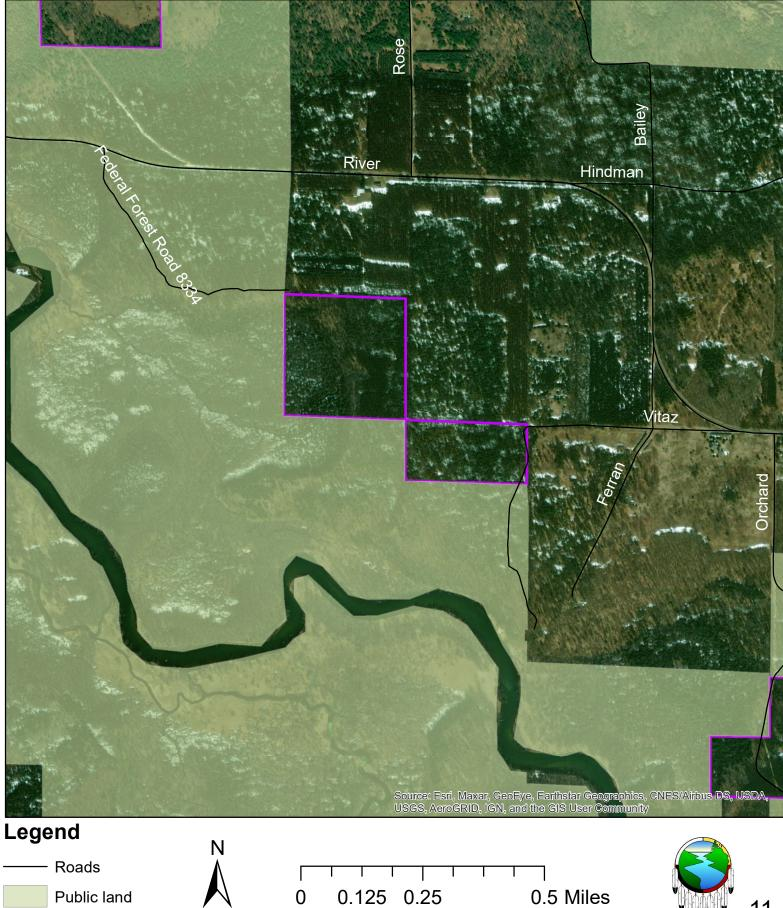
Griffith road and Bear creek Properties

Total acreage = 329



Vitaz road Property

Total acreage = 60

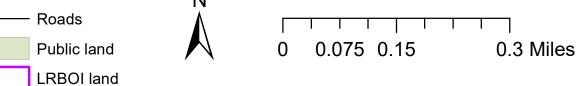


LRBOI land

11

Orchard Landing Property Total acreage = 49

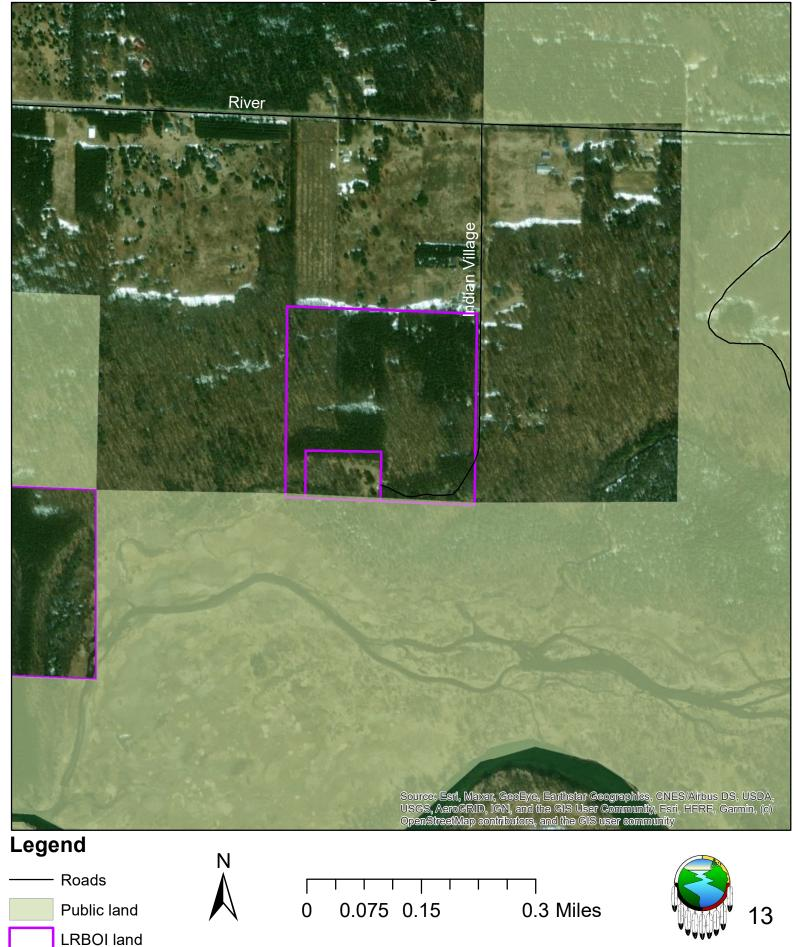






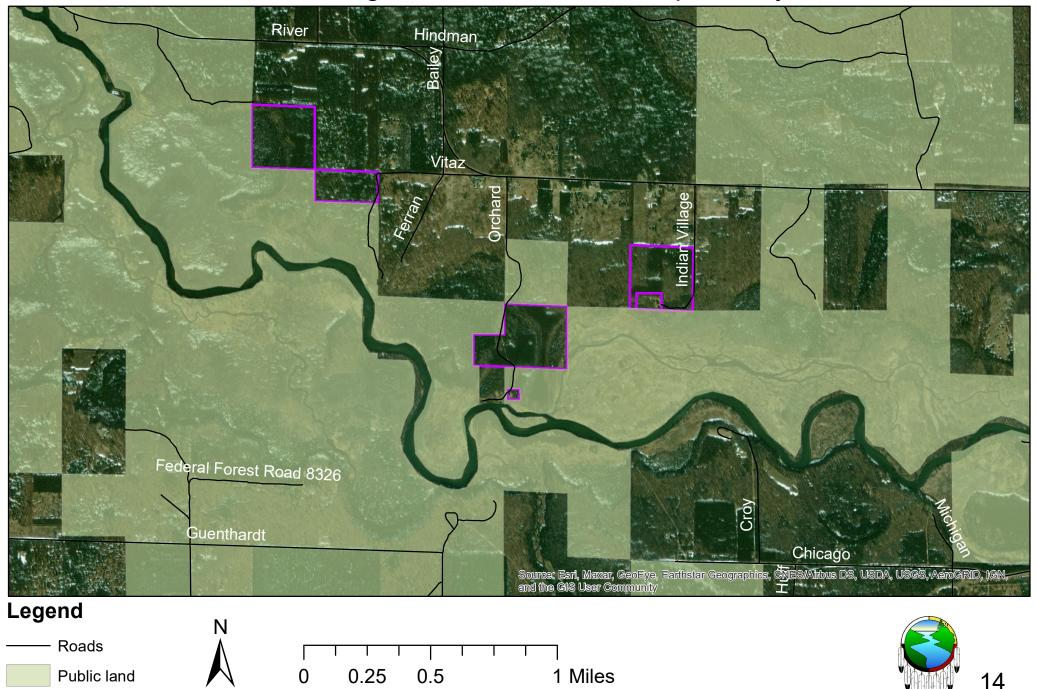
Indian Village road Property

Total acreage = 40



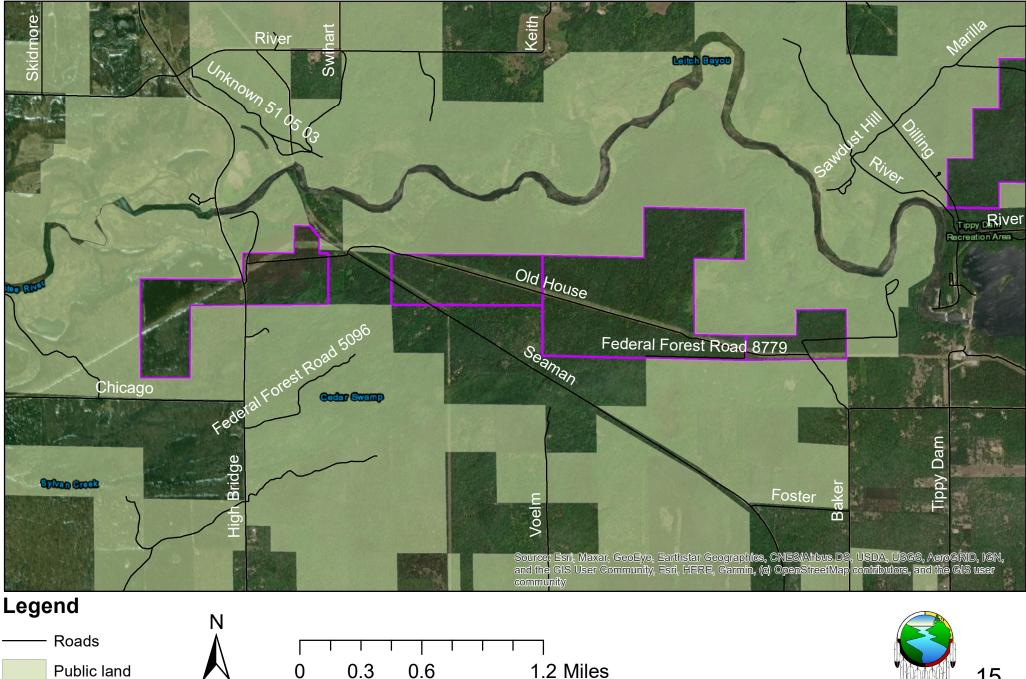
Vitaz road, Orchard Landing, and Indian Village road Properties

Total acreage = 60, 49, and 40, respectively

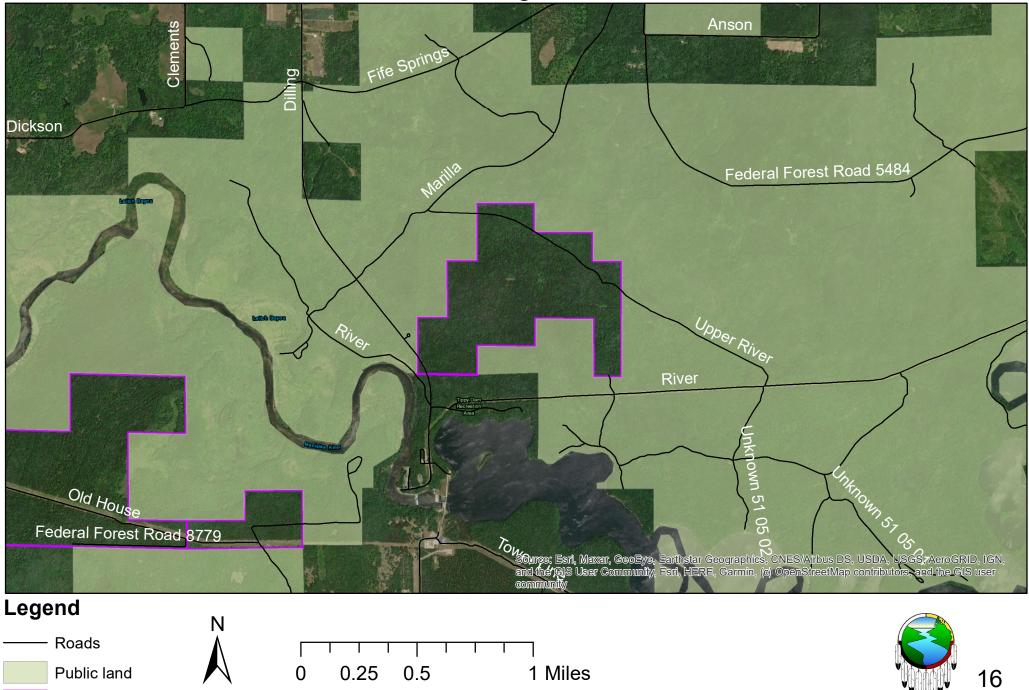


High Bridge and Old House road Properties

Total acreage = 179 and 517, respectively



Tippy Dam Property Total acreage = 257



Custer Property Total acreage = 700

